

India Meteorological Department (Ministry of Earth Sciences)

BULLETIN NO. 79 (ARB/01/2023)

TIME OF ISSUE: 0345 HOURS IST DATED: 17.06.2023

FROM: INDIA METEOROLOGICAL DEPARTMENT (FAX NO. 24643965/24699216/24623220)

TO: CONTROL ROOM, NDM, MINISTRY OF HOME AFFAIRS (FAX.NO. 23093750)

CONTROL ROOM NDMA (FAX.NO. 26701729)

CABINET SECRETARIAT (FAX.NO.23012284, 23018638)

PS TO HON'BLE MINISTER FOR S & T AND EARTH SCIENCES (FAX NO.23316745)

SECRETARY, MOES (FAX NO. 24629777)

H.Q. (INTEGRATED DEFENCE STAFF AND CDS) (FAX NO. 23005137/23005147)

DIRECTOR GENERAL, DOORDARSHAN (23385843)

DIRECTOR GENERAL, AIR (23421105, 23421219)

PIB MOES (FAX NO. 23389042)

UNI (FAX NO. 23355841)

D.G. NATIONAL DISASTER RESPONSE FORCE (NDRF) (FAX NO. 26105912, 2436 3260)

DIRECTOR, PUNCTUALITY, INDIAN RAILWAYS (FAX NO. 23388503)

CHIEF SECRETARY, KERALA (FAX NO. 0471-2327176)

ADMINISTRATOR, LAKSHADWEEP ISLANDS (FAX NO. 0413-262184)

CHIEF SECRETARY, TAMILNADU (FAX NO. 044-25672304)

CHIEF SECRETARY, GOA (FAX NO. 0832-2415201)

CHIEF SECRETARY, KARNATAKA (FAX NO. 080-22258913)

CHIEF SECRETARY, MAHARASHTRA (FAX NO. 022- 22028594)

CHIEF SECRETARY, GUJARAT (FAX NO. 079-23250305)

CHIEF SECRETARY, DAMAN & DIU (FAX NO. 0260-2230775)

CHIEF SECRETARY, DADRA & NAGAR HAVELI (FAX NO. 0260-2645466)

Sub: Severe Cyclonic Storm "Biparjoy" (pronounced as "Biporjoy") over Saurashtra & Kutch

The Severe Cyclonic Storm "Biparjoy" (pronounced as "Biporjoy") over Saurashtra & Kutch moved northeastwards with a speed of 13 kmph during past 6-hours and lay centered at 0230 hours IST of 16th June, 2023 over the same region near latitude 23.5°N and longitude 68.9°E, about 40 km northeast of Jakhau Port (Gujarat) and 30 km north of Naliya.

It is very likely to move nearly northeastwards across north Gujarat and weaken gradually into a cyclonic storm over Saurashtra & Kutch by early morning of 16th June and subsequently into a depression over south Rajasthan by evening of the same day.

Forecast track and intensity are given below:

Date/Time(IST)	Position (Lat. ⁰ N/ long. ⁰ E)	Maximum sustained surface wind speed (Kmph)	Category of cyclonic disturbance
16.06.23/0230	23.5/68.9	90-100 Gusting To 110	Severe Cyclonic Storm
16.06.23/0530	23.8/69.4	75-85 Gusting To 95	Cyclonic Storm
16.06.23/1130	24.3/70.2	50-60 Gusting To 70	Deep Depression
16.06.23/1730	25.0/71.2	35-45 Gusting To 55	Depression

(i) Heavy Rainfall warning:

• Light to moderate rainfall at most places with heavy to extremely heavy rainfall at isolated places very likely over Saurashtra & Kutch, north Gujarat region and south Rajasthan on 16th and over southeast Rajasthan & adjoining North Gujarat region on 17th June.

(ii) Wind warning:

Northeast Arabian Sea: Gale wind speed reaching 90-100 kmph gusting to 110 kmph prevailing over the region likely to decrease gradually and becoming squally wind speed reaching 50-60 kmph gusting to 70 kmph by 16th June morning.

Eastcentral Arabian Sea: Squally wind speed reaching 40-50 kmph gusting to 60 kmph is likely to prevail till noon of 16th June.

Wind warning along & off Saurashtra & Kutch coasts (Kachchh, Devbhumi Dwarka, Porbandar, Jamnagar, Rajkot, Junagarh and Morbi districts) including Gulf of Kutch:

- Gale wind speed reaching 90-100 kmph gusting to 110 kmph is prevailing along & off Kachchh, Devbhumi Dwarka, Porbandar, Jamnagar, Rajkot, Junagarh and Morbi districts. It would decrease gradually becoming 75-85 kmph gusting to 95 kmph over Kachchh and adjoining districts of Saurashtra & Kutch by 16th early morning and squally wind speed reaching 45-55 kmph gusting to 65 kmph by 16th June noon.
- Squally wind speed reaching 50-60 kmph gusting to 70 kmph very likely to prevail along & off remaining districts of Saurashtra coast till 16th June morning and decrease thereafter.

Wind Warning for South Rajasthan

• Squally wind speed reaching 40-50 kmph gusting to 60 kmph is likely over South Rajasthan during 16th noon to evening and 35-45 kmph gusting to 55 kmph till 17th June morning.

(iii) Sea condition

Prevailing very high to high sea condition over northeast Arabian Sea would improve gradually and become rough by 16th June noon.

Along & off Saurashtra& Kutch coasts:

Very high to high Sea condition prevailing over the region is likely to become very rough to rough by 16^{th} June noon and improve thereafter.

(iv) Damage expected over Kachchh, Devbhumi Dwarka, Porbandar, Jamnagar, Morbi & Junagarh & Rajkot districts of Gujarat during next 3 hours:

- Major damage to thatched houses/ huts. Roof tops may blow off. Unattached metal sheets may fly.
- ➤ Minor damage to power and communication lines.
- > Major damage to Kutcha and some damage to Pucca roads. Flooding of escape routes.
- ➤ Breaking of tree branches, uprooting of large avenue trees. Moderate damage to banana and papaya trees. Large dead limbs blown from trees.
- Major damage to coastal crops.
- > Damage to embankments/ salt pans.

(v) Fishermen Warning & Action Suggested (Kachchh, Devbhumi Dwarka, Porbandar, Jamnagar, Rajkot, Junagarh and Morbi districts) and for Offshore & Onshore Industries till 16th June noon: (Graphics Attached)

- > Total suspension of fishing operations over northeast and adjoining eastcentral Arabian Sea till 16th June morning.
- > Judicious regulation of offshore and onshore activities.
- > Ports along the west coast of India may take necessary precautions.
- ➤ Naval base operations may maintain necessary precautions.
- Movement in motor boats unsafe.
- Judicious regulation of rail and road traffic.

- Tourism activities may be regulated over these areas.
- People in affected areas to remain indoors.

(vi) Post Landfall Outlook for interior districts of Saurashtra and north Gujarat region (Districts apart from those mentioned under warning above):

After the landfall the system is very likely to move northeastwards, across north Gujarat and weaken gradually. It is likely to maintain the intensity of Cyclonic Storm till the morning of 16th June and thereafter it will weaken gradually into a Depression over south Rajasthan by evening of the same day.

Light to moderate rainfall at most places with heavy to extremely heavy rainfall at isolated places very likely over Banaskantha and Patan; heavy to very heavy at isolated places over Kachchh, Morbi, Mehsana and Sabarkantha of north Gujarat and isolated heavy rainfall over remaining districts on 16th June.

Light to moderate rainfall at most places with heavy to very heavy rainfall at isolated places likely over Banaskantha and Sabarkantha on 17th June.

Damage expected over interior districts of Saurashtra and north Gujarat region (Districts apart from those mentioned under warning):

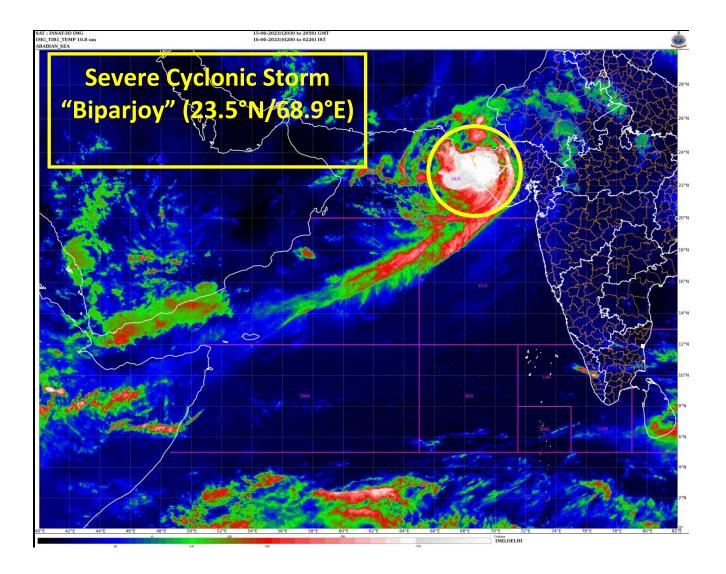
(i) Damage to Kutcha and minor damage to Pucca roads. (ii) Water logging and flooding in low lying areas (iii) Breaking of tree branches, uprooting of small tree and damage to orchards.

People in affected areas are advised to remain indoors.

The system is under continuous surveillance and the next message will be issued at 0830 hours IST of today, the 16th June, 2023.

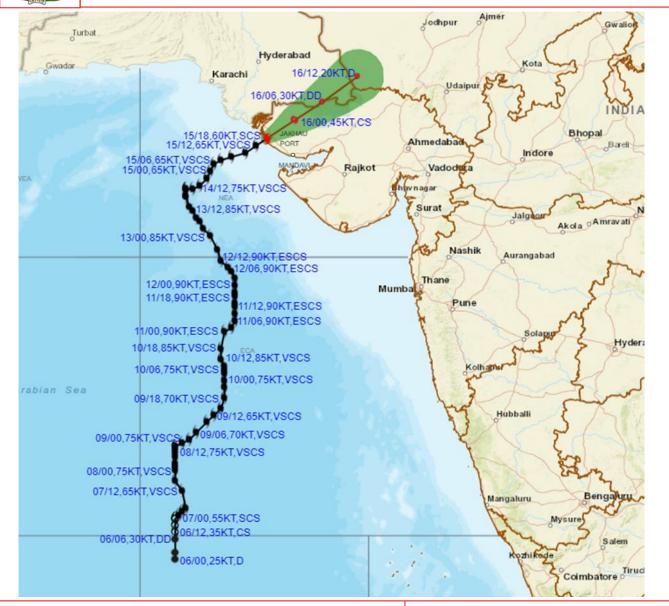
(S. P. Singh) Scientist C, Cyclone Warning Division, New Delhi

Copy to: ACWC Kolkata/ ACWC Chennai/ CWC Bhubaneswar/CWC Visakhapatnam/CWC Ahmedabad/ MO Port Blair/MC Raipur/MC Bhopal/MC Hyderabad/RMC Nagpur LEGEND: Heavy Rainfall: 64.5 to 115.5mm, Very Heavy Rainfall: 115.6 to 204.4mm Most Places: more than 76% of total stations, Isolated Places: Less than 25% of total





OBSERVED AND FORECAST TRACK ALONGWITH CONE OF UNCERTAINITY OF SEVERE CYCLONIC STORM "BIPARJOY" OVER SAURASHTRA & KUTCH BASED ON 1800 UTC (2330 IST) OF 15TH JUNE 2023.



DATE/TIME IN UTC IST=UTC + 0530

L: LOW PRESSURE AREA

WML: WELL MARKED LOW PRESSURE AREA

D: DEPRESSION (17-27 KT)

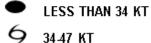
DD: DEEP DEPRESSION (28-33 KT) CS: CYCLONIC STORM (34-47 KT)

SCS: SEVERE CYCLONIC STORM (48-63KT)

VSCS: VERY SEVERE CYCLONIC STORM (64-89 KT)

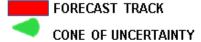
ESCS: EXTREMELY SEVERE CYCLONIC STORM (90-119 KT)

SuCS: SUPER CYCLONIC STORM € 120 KT)



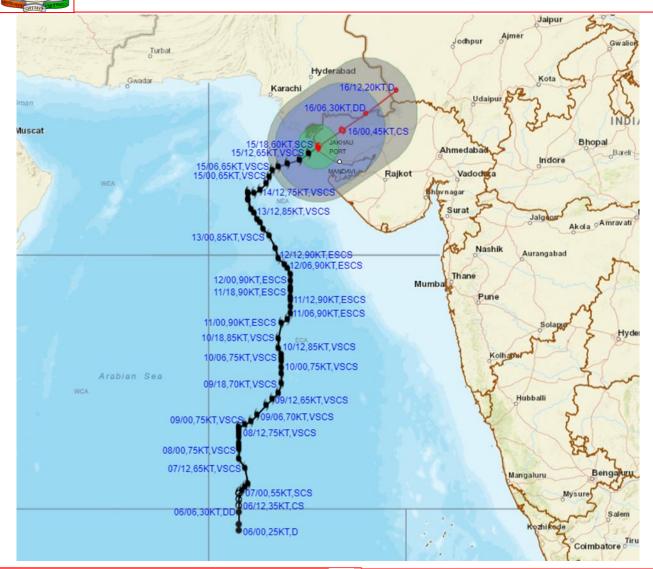








OBSERVED AND FORECAST TRACK ALONGWITH QUADRANT WIND DISTRIBUTION OF SEVERE CYCLONIC STORM "BIPARJOY" OVER SAURASHTRA & KUTCH BASED ON 1800 UTC (2330 IST) OF 15TH JUNE 2023.



DATE/TIME IN UTC IST=UTC + 0530

L: LOW PRESSURE AREA

WML: WELL MARKED LOW PRESSURE AREA

D: DEPRESSION (17-27 KT)
DD: DEEP DEPRESSION (28-33 KT)
CS: CYCLONIC STORM (34-47 KT)

SCS: SEVERE CYCLONIC STORM (48-63KT)

VSCS: VERY SEVERE CYCLONIC STORM (64-89 KT) ESCS: EXTREMELY SEVERE CYCLONIC STORM (90-119 KT)

SuCS: SUPER CYCLONIC STORM (≥ 120 KT)

LESS THAN 34 KT

6 34.47 KT

≥ 48 KT

OBSERVED TRACK FORECAST TRACK

CONE OF UNCERTAINTY

AREA OF MAXIMUM SUSTAINED WIND SPEED:

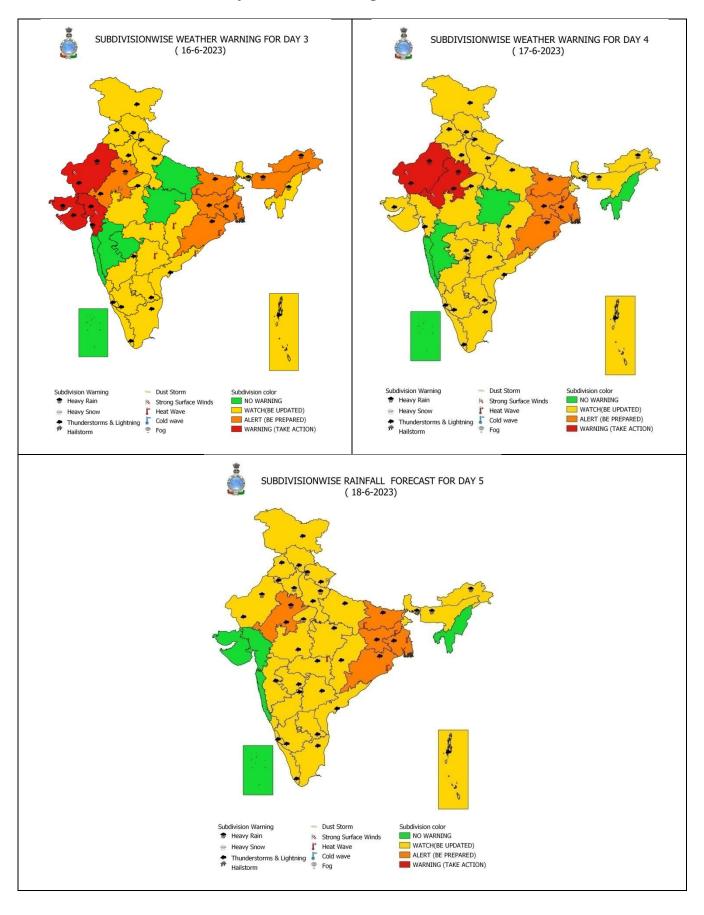
28-33 KT (52-61 KMPH) 34-49 KT (62-91 KMPH) 50-63 KT (92-117 KMPH)

≥ 64 KT (≥118 KMPH)

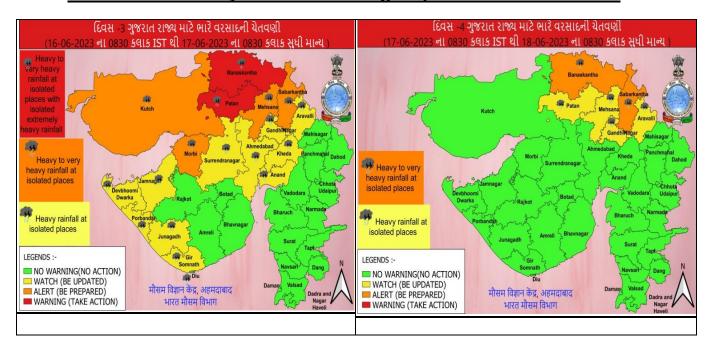
IMPACT OVER THE SEA

IMPACI OVER THE SEA			
MSW (knot/km)	ph) Impact	Action	
28-33 (52-61)	Very rough seas	Total suspension of fishing operations	
34-49 (62-91)	High to very high seas	Total suspension of fishing operations	
50-63 (92-117)	Very high seas	Total suspension of fishing operations	
≥ 64 (≥118)	Phenomenal	Total suspension of fishing operations	

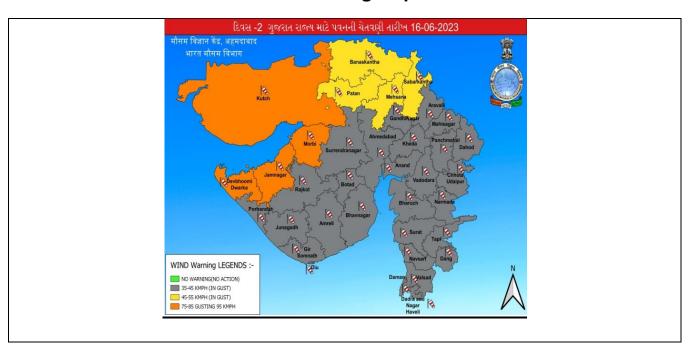
All India Heavy Rainfall Warning for 16th to 18th June 2023



District-wise Heavy Rainfall Warning Maps for 16th to 17th June



District-wise Wind Warning Maps for 16th June



<u>District-wise Heavy Rainfall Warning Maps for 16th, 17th and 18th June for Rajasthan</u>

